Heritage Asset Survey						
Building Name:			Building Reference Nur	nber:		
Stable range to north-			LL5037			
Government House M	ess		Listing Grade:			
Building Address:						
13 Farnborough Roa	ad					
Aldershot						
Hampshire	ampshire				_	
GU11 2HD			II* Locally	Listed +		
Listing Criteria Met	G, H, I					
(see Box B of the						
SPD)						
Date Locally Listed:			Conservation Area:	Yes: No:		
Former range of stables, now part residential and part unoccupied. c1883. Red brick in Flemish bond, pebbledash to southern cross range with natural slate roof. Long range of single-storey blocks with single-storey plus loft ranges and two-storey coach house and accommodation loosely defining a stable yard to the east defined by clay paviours falling to a gulley. Windows are a mix of multi-pane timber casements, timber vertical sliding sashes and uPVC replacements and later insertions, all with flat gauged or cambered brick arches. Much alteration has occurred to the southern end of the stables with part having been converted to residential accommodation. Late 20 th century garage doors replace original stable entrance to east facade. Coach house and tack room to the north are the best preserved with large double timber doors with original ironmongery, door and loft opening. Decorative brick aprons below windows to coach house match those to Government House Mess. A good example of the type despite some major alterations and interventions and forming an important group with the Grade II listed Government House Mess and the locally listed Kitchen Garden Wall to the west and the Guardhouse to the south.						
Condition Survey: 1 -	5 2 Poor 3	Fair	4 Good 5	Excellent		
Roof		2/3	Walls		4	
Weather Penetration		2	Stability		4	
Spread		4	Plumb		4	
Sag		4	Local Building Crackin	g	4	
Covering		2/3	Pointing		4	
Abutments		2/3	Roofspread		4	

Weathering Detail (Valleys etc.)	2/3	Spalling	4
Flashing	4	EV. Rising Damp	4
Rain Water Goods	2/3	Settlement	4
Chimneys	3	Lintels	4
Other Features	2/3	Timber Frame	n/a
Windows / Doors	2/3	Nogging	n/a
Front Principal Windows	3	Post Joints	n/a
Other Windows	4	Masonry	n/a
Doors and Surroundings	4	Stucco / Render-Plaster	n/a
Boundary Walls or Gates	n/a	Outbuildings	n/a
it is likely that the stables, kitchen garde	n wall and	l louse Mess (Grade II) was constructed in 18 guardhouse were built contemporaneously.	The

it is likely that the stables, kitchen garden wall and guardhouse were built contemporaneously. The buildings appear in plan as seen today on the 1897 Ordnance Survey (1:2500) map. This map shows additional buildings to the west and east making up what would have been a considerable group of stabling and outbuildings.

Despite some particularly unsympathetic and intrusive alterations to these buildings they retain much of their functional character and quality. The paved yard to the east is a particularly good survival. The grouping of these buildings with the main house, kitchen garden wall and guardhouse is of high significance especially given the nationally recognised importance of Government House Mess. For these reasons the stables are considered to have high evidential (in their altered and original states), historic (in terms of association with Government House Mess) and aesthetic value as good examples of their type.

Ownership Type	(please tick the	appropriate box below):
-----------------------	------------------	-------------------------

Private	Local Authority	
1 mate	Looar / tatrionty	
Religious / Charity	Stat Undertakers	
Religious / Onality	Olar Onderlakers	
Company	Crown	ч
Company	CIOWII	т

Photographs

Date Taken: 24/09/2010

Any Further Comments:

The north range and the coach house are presently not in use and vulnerable to falling rapidly into disrepair – loose roof slates and excessive vegetation are signs of potential neglect.

Surveyor: JW

	Client	RUSHMOOR BOROUGH COUNCIL	Title	LOCAL LIST PHOTOGRAPHIC LOG
PHOTOGRAPHIC				MALA
LOG - LL5037	Date	24/09/2010	Signed	NLAID;



Stable Block to north-east of Government House, 13 Farnborough Road, Aldershot – east elevation



Stable Block to north-east of Government House, 13 Farnborough Road, Aldershot – east elevation (part)

	Client	RUSHMOOR BOROUGH COUNCIL	Title	LOCAL LIST PHOTOGRAPHIC LOG
PHOTOGRAPHIC				SNA 11
LOG - LL5037	Date	24/09/2010	Signed	KUTAD;




Stable Block to north-east of Government House, 13 Farnborough Road, Aldershot – paved stable yard to east



Stable Block to north-east of Government House, 13 Farnborough Road, Aldershot – intrusive modern window insertion

	Client	RUSHMOOR BOROUGH COUNCIL	Title	LOCAL LIST PHOTOGRAPHIC LOG
PHOTOGRAPHIC				MALA
LOG - LL5037	Date	24/09/2010	Signed	NUAAD:



Stable Block to north-east of Government House, 13 Farnborough Road, Aldershot – inappropriate garage door insertion

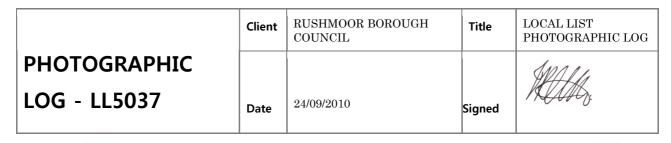
	Client	RUSHMOOR BOROUGH COUNCIL	Title	LOCAL LIST PHOTOGRAPHIC LOG
PHOTOGRAPHIC				MALL.
LOG - LL5037	Date	24/09/2010	Signed	KLAID;



Stable Block to north-east of Government House, 13 Farnborough Road, Aldershot – part east elevation and northern range



Stable Block to north-east of Government House, 13 Farnborough Road, Aldershot – part east elevation (coach house)





Stable Block to north-east of Government House, 13 Farnborough Road, Aldershot – part east elevation (former stables)



Stable Block to north-east of Government House, 13 Farnborough Road, Aldershot – part east elevation (former stables and cottage (to southern end)

	Client	RUSHMOOR BOROUGH COUNCIL	Title	LOCAL LIST PHOTOGRAPHIC LOG
PHOTOGRAPHIC				ANA 11
LOG - LL5037	Date	24/09/2010	Signed	MTAIL;



Stable Block to north-east of Government House, 13 Farnborough Road, Aldershot – part east elevation (former stables and cottage (to southern end)



Stable Block to north-east of Government House, 13 Farnborough Road, Aldershot – window detail to northern range

	Client	RUSHMOOR BOROUGH COUNCIL	Title	LOCAL LIST PHOTOGRAPHIC LOG
PHOTOGRAPHIC				MALA
LOG - LL5037	Date	24/09/2010	Signed	NLAID;



Stable Block to north-east of Government House, 13 Farnborough Road,

Aldershot – photomontage of east elevation



Stable Block to north-east of Government House, 13 Farnborough Road, Aldershot – paved stable yard to east; gulley detail

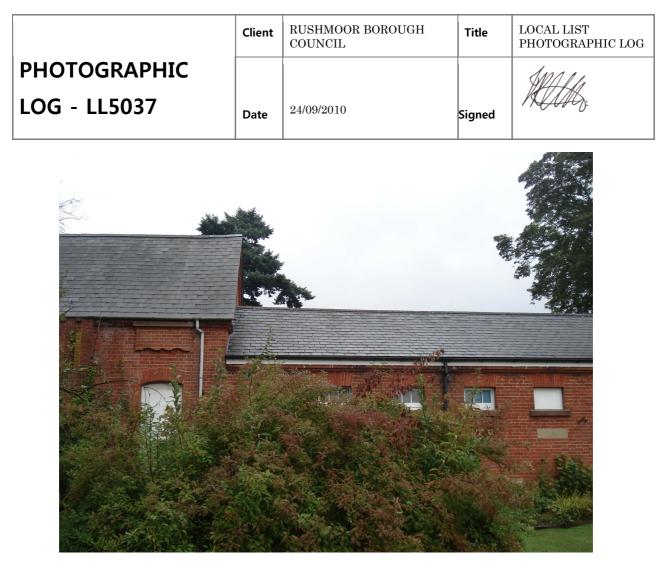
	Client	RUSHMOOR BOROUGH COUNCIL	Title	LOCAL LIST PHOTOGRAPHIC LOG
PHOTOGRAPHIC				SNA 11
LOG - LL5037	Date	24/09/2010	Signed	KUTAD;



Stable Block to north-east of Government House, 13 Farnborough Road, Aldershot – west elevation (part)



Stable Block to north-east of Government House, 13 Farnborough Road, Aldershot west elevation (part)



Stable Block to north-east of Government House, 13 Farnborough Road, Aldershot – west elevation (part)



Stable Block to north-east of Government House, 13 Farnborough Road, Aldershot – west elevation (part)

	Client	RUSHMOOR BOROUGH COUNCIL	Title	LOCAL LIST PHOTOGRAPHIC LOG
PHOTOGRAPHIC				MALL.
LOG - LL5037	Date	24/09/2010	Signed	KUTAL;



Stable Block to north-east of Government House, 13 Farnborough Road, Aldershot – west elevation (part)